

# LAND AUCTION

View auction details, updates, or more pictures at www.midwestlandauctions.com or www.appraisalandrealestateservices.com

76.32 Acres m/l, Grundy County, IA

Parcel 1–76.32 Acres m/l
John Buskohl Estate

Date: November 7, 2019

Time: 10:05 am

**Auction Site:** Conrad American

Legion

Address: 102 E Center St, Conrad,

IA 50621

## Auction Information **Method of Sale:**

This property will be offered at PUB-LIC AUCTION as a single parcel. The bid will be per acre and will be multiplied by their respective acres (Parcel 1: 76.32 acres) to determine total sale price. If you can not be present at this auction, you may bid online, by phone, or by a confidential proxy bid. Please contact agents to make arrangements prior to auction day.

#### Seller:

John Buskohl Estate

#### Agency:

Appraisal and Real Estate Services and their representatives are Agents of the Seller.

#### Terms:

High bidder of real estate to pay 10% of the purchase price to Appraisal & Real Estate Services Trust Account on November 7, 2019. Successful bidder will sign a Real Estate Agreement providing full cash settlement on or before January 9, 2020. Successful bidders are purchasing with no financing contingencies and must be prepared for cash settlement of their purchase. Final settlement and payment of the balance of purchase price to be by cashier's check or wire transfer at closing, on or before January 9, 2020

Sale is subject to terms and provisions of existing farm lease until March 1, 2020, with seller retaining all of the 2019 Cash Rent. Formal termination has been completed for the 2019 crop year. Sellers have every intention of selling this property, but reserves the right to reject any and all bids.

#### Possession:

At Closing, on or before January 9, 2020 subject to lease until March 1, 2020.

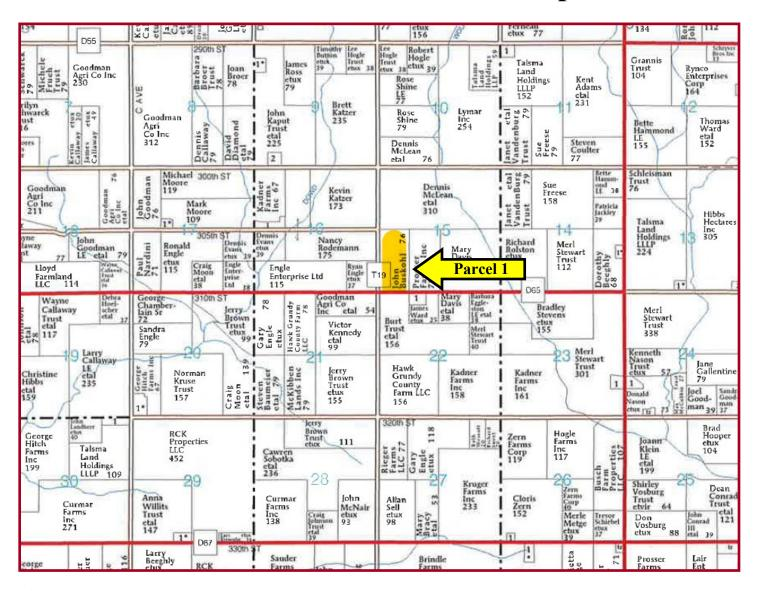
<u>Farm Located:</u> Section 15 of Felix Township in Grundy County, Iowa. Farm is located 3 miles northwest of Conrad, Iowa.

The information gathered for this brochure is from sources deemed reliable, but cannot be guaranteed by ARES or its staff.

Jammie W. Howard, Broker
Cell: 319-231-4484
jwhoward@traer.net
www.appraisalandrealestateservices.com

Contact for more Information: Appraisal & Real Estate Services 504 Second St Traer, IA 50675 Office: 319-478-2990

## Plat Map: All Parcels



### Announcements:

Property information provided herein was obtained from sources deemed reliable, but Appraisal and Real Estate Services makes no guarantees as to its accuracy. All prospective bidders are urged to fully inspect the property, its condition and to rely on their own conclusions. The property is being sold "As Is—Where Is" and the buyers are purchasing subject to any easements or restrictions recorded.

Any announcements made auction day by Appraisal and Real Estate Services will take precedence over any previous printed material or oral statements. Bidding increments are solely at the discretion of the Auctioneer. All acreage figures are based on information currently available, but they are not guaranteed.

Jammie W. Howard, Broker
Cell: 319-231-4484
jwhoward@traer.net
www.appraisalandrealestateservices.com

Contact for more Information: Appraisal & Real Estate Services 504 Second St Traer, IA 50675 Office: 319-478-2990

## Aerial Photo: All Parcels



Jammie W. Howard, Broker
Cell: 319-231-4484
jwhoward@traer.net
www.appraisalandrealestateservices.com

Contact for more Information: Appraisal & Real Estate Services 504 Second St Traer, IA 50675 Office: 319-478-2990

## FSA Farm Data: All Parcels

FARM: 1732

lowa U.S. Department of Agriculture

Grundy Farm Service Agency Report ID: FSA-156EZ Abbreviated 156 Farm Record Prepared: 10/8/15 2:36 PM

Crop Year: 2016 Page: 1 of 1

DISCLAIMER: This is data extracted from the web farm database. Because of potential messaging failures in MIDAS, this data is not guaranteed to be an accurate and complete representation of data contained in the MIDAS system, which is the system of record for Farm Records.

NONE

Farm Identifier

Recon Number

Farms Associated with Operator:

None

CRP Contract Number(s): None

Farmland 74.24	Cropland	DCP Cropland	WBP	WRP/EWP	CRP Cropland	GRP	Farm Status	Number of Tracts
74,24	74.01	74.01	0,0	0,0	0.0	0.0	Active	1
State Conservation	Other Conservation	Effective DCP Cropland	Double Cropped	MPL/FWP	Native Sod		FAV/WR History	
0.0	0.0	74.01	0.0	0.0	0.0		N	

ARC/PLC

ARC-IC ARC-CO NONE CORN, SOYBN

PLC NONE PLC-Default NONE

_							
Crop	Base Acreage	CTAP Tran Yield	PLC Yield	CCC-505 CRP Reduction			
CORN	37.5		189	0.0			
SOYBEANS	36.5		55	0,0			
Total Base Acres:	74.0						

Tract Number: 3299

Description: FELX 15 W1/2 OF SW1/4

FAV/WR History Ν

BIA Range Unit Number:

HEL Status: NHEL: no agricultural commodity planted on undetermined fields

Wetland Status: Wetland determinations not complete

WL Violations: None

Farmland	Cropland	DCP Cropland		WBP	WRP/EWP	CRP Cropland	GRP
74.24	74.01	74,01		0.0	0.0	0.0	0.0
State Conservation	Other Conservation	Effective DCP Cropland	ı	Double Cropped	MPL/FWP	Native Sod	
0.0	0,0	74.01		0.0	0.0	0,0	
Crop	Base Acreage	CTAP Tran Yield	PLC Yield	CCC-505 CRP Reduction			

Crop	Acreage	Yield	Yield	CRP Reduction
CORN	37,5		189	0.0
SOYBEANS	36.5		55	0,0
Total Base Acres	74.0			


Owners: JOHN BUSKOHL

Other Producers: None

Jammie W. Howard, Broker Cell: 319-231-4484 jwhoward@traer.net www.appraisalandrealestateservices.com

Contact for more Information: **Appraisal & Real Estate Services** 504 Second St Traer, IA 50675 Office: 319-478-2990

Aerial Photo/Soil Map: Parcel 1



## **Property Information:** Parcel 1-76.32 Acres m/l

- 76.32 acres taxable +/-
- 74 acres tillable +/-
- No CRP
- Tillable CSR2 94

## **Legal Description:**

W 1/2 of SW 1/4, All in Section 15, Township 86 North, Range 18 West of 5th P.M., Grundy County, Iowa. Actual legal to be determined by abstract.


## **Real Estate Taxes—Estimated:**

\$2,290/year

## **FSA Data- Estimated:**

Corn Base Acres: 37.5 Corn PCL Yield: 189

## 119 118 120B



County: Grundy 15-86N-18W Location: Township: Felix Acres: 74.01 9/17/2019





Area Symbol: IA075, Soil Area Version: 24							
Code	Soil Description	Acres	Percent of field	Non-Irr Class *c	CSR2**	CSR	*n NCCPI Soybeans
119	Muscatine silty clay loam, 0 to 2 percent slopes	30.34	41.0%	lw	100	100	91
118	Garwin silty clay loam, 0 to 2 percent slopes	21.19	28.6%	llw	90	95	87
120B	Tama silty clay loam, 2 to 5 percent slopes	12.28	16.6%	lle	95	95	79
11B	Colo-Ely complex, 0 to 5 percent slopes	6.09	8.2%	llw	86		74
595	Harpster silty clay loam, 0 to 2 percent slopes	4.11	5.6%	llw	79	85	93
Weighted Averag						*_	*n 86.6

Soils Map

Jammie W. Howard, Broker Cell: 319-231-4484 jwhoward@traer.net www.appraisalandrealestateservices.com

Contact for more Information: **Appraisal & Real Estate Services** 504 Second St Traer, IA 50675 Office: 319-478-2990

Parcel 1: Photos





Jammie W. Howard, Broker
Cell: 319-231-4484
jwhoward@traer.net
www.appraisalandrealestateservices.com

Contact for more Information: Appraisal & Real Estate Services 504 Second St Traer, IA 50675 Office: 319-478-2990



# Reasons to Choose Appraisal & Real Estate Services

- Over 50 years of combined Experience Residential, Commercial & Ag Properties
- Expertise in Local Market gives you an educated Market Analysis at no Charge.
- Large Marketing Area since we are a Member of both, Northeast Iowa Regional Board of Realtors MLS and Mid-Iowa Regional Board of Relators MLS.
- Successful Record Auctioning Farm Land with Online Bidding
- Large Community Performance with Small Town Charm www.appraisalandrealestateservices.com or www.midwestlandauctions.com

Jammie W. Howard, Broker
Cell: 319-231-4484
jwhoward@traer.net
www.appraisalandrealestateservices.com

Contact for more Information: Appraisal & Real Estate Services 504 Second St Traer, IA 50675 Office: 319-478-2990